Automated Texture Classification and Landform Taxonomy for Populating a GIS

Martin J Vickers Tony C Cook Institute of Mathematical and Physical Sciences, University of Aberystwyth



Todays talk

- An introduction to my PhD project
- Preceding work by Gibbens, M (2008)
- Limitations of this work
- How one might go about improving it
- What's been done so far past six months
- Future work next two and a half years
- Questions

Introduction

- Increasing amounts of data to analyse
- Lots of work on feature extraction
- Less work on textural extraction


Taxonomies for Image Set Analysis Gibbens, M (2008)

- Image Segmentation
- Image Region modelling
 - Description
- Taxonomy construction
- Case Study: Clementine Lunar spacecraft data

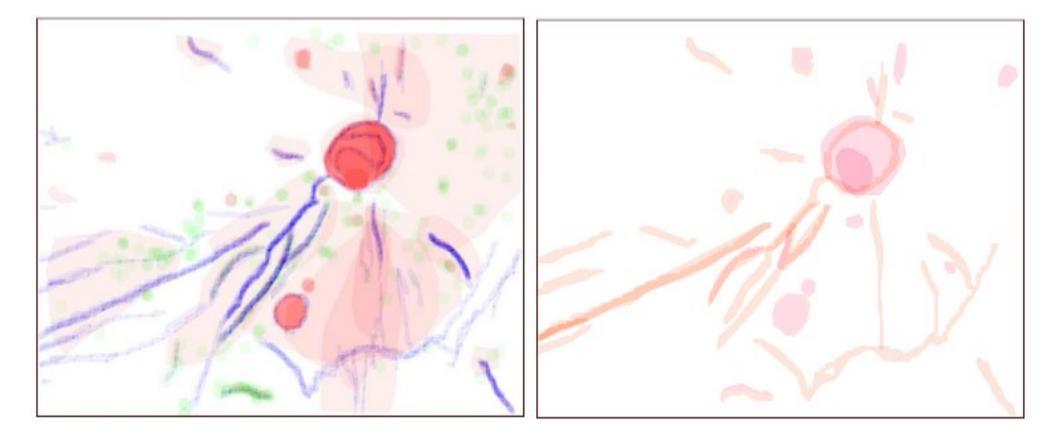
Image segmentation

- Consensus Regions
- Blob detection followed by watershed


Consensus Regions




Consensus Regions



Blob Detection (1)



Blob Detection (2)



Blob Detection (3)


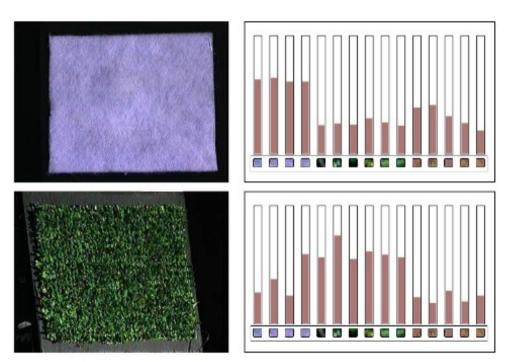
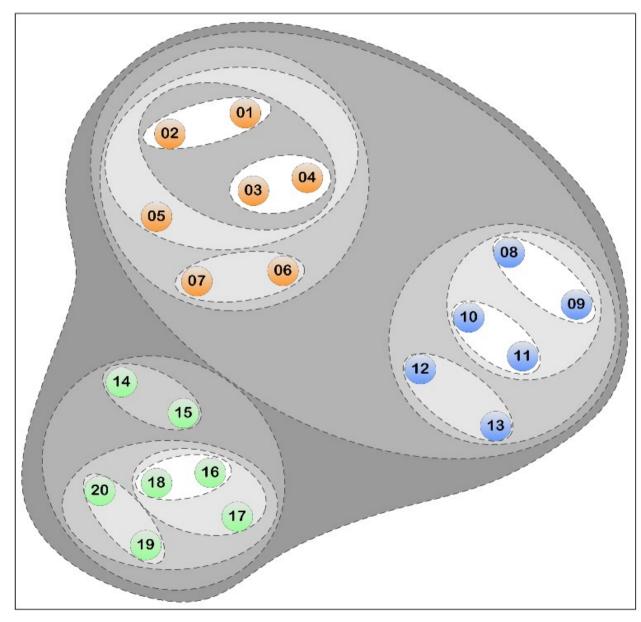


Image Region modelling

- Textural Analysis
 - Texton
 - LM vs. VZ
 - Dictionary construction




Taxonomy - Agglomerative Clustering

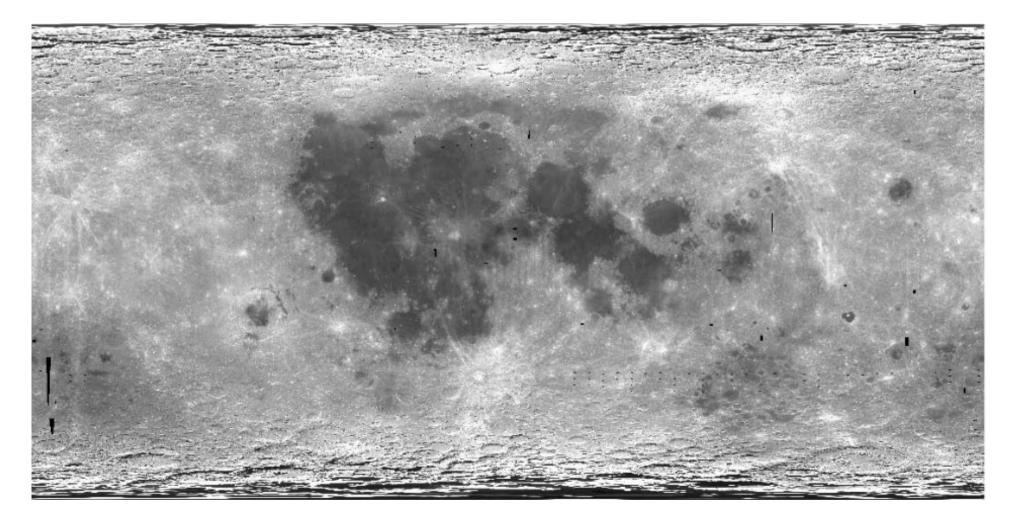


Taxonomy – PR measure

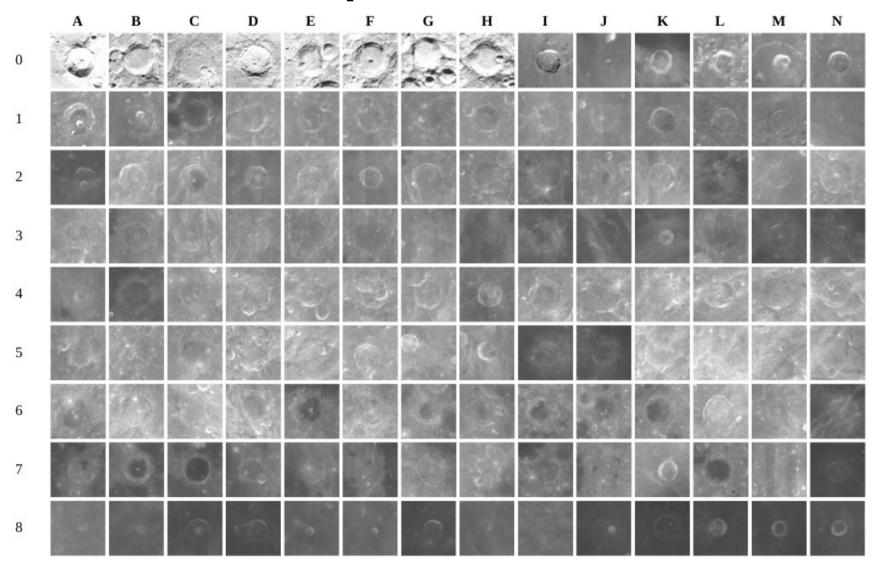
$$P(x) = \frac{\binom{a}{x_a}\binom{b}{x_b}}{\binom{a+b}{n}}$$

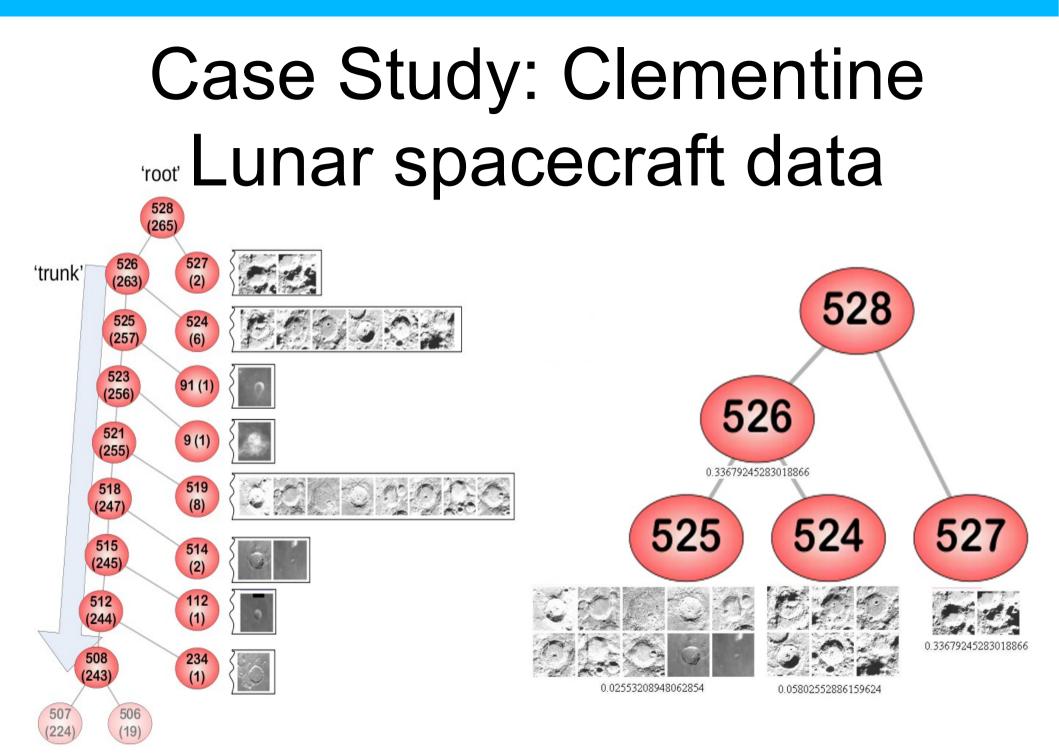


Case Study: Clementine Lunar spacecraft data



Case Study: Clementine Lunar spacecraft data





Case Study: Clementine Lunar spacecraft data

http://localhost/lunar/craterBB/PIX25Rot/parse_sub!	5.php - Microsoft Internet Explorer	
File Edit View Favorites Tools Help		A*
🚱 Back 🔹 🌍 🔹 📓 🏠 🔎 Search 📌 Favorites 🤣 🎯 - 嫨 🖂 - 🛄 🎉 🦓		
Address 🗃 http://localhost/lunar/craterBB/PIX25Rot/parse_sub5.php)	💌 🄁 Go 🛛 Links
<u>Cluster 528</u>		1
Cluster 526		Cluster 527
Cluster 525	Cluster 524	and and is
1 dr - 10	P. P. C.	and a market
	A CHARLES	[2][0][0][0][0]
MAR A	- A:24	0.33679245283018866 split
[147][38][18][1][53]	[5][1][0][0][0]	
0.02553208948062854	0.05802552886159624 split	
	(obiit)	
[152][39][18][1][53] 0.33679245283018866		
0.550772 15205010000		
ê		Scal intranet

Limitations

- Processing time vs. ability to cope with unforeseen image data
- Image region modelling largely dependent upon segmentation
- No user-based query interface to the taxonomy

Improvements

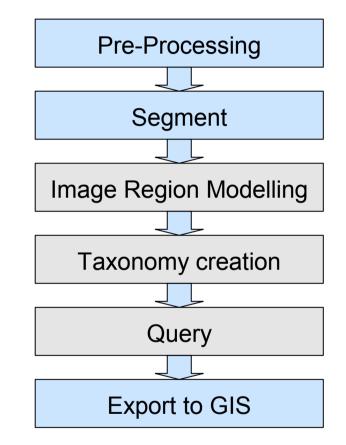
- Review and extend with more complicated case studies
- Improve image segmentation
- Query based taxonomy interface
- Ground Truth
- Integrate taxonomy with standard GIS formats

Work been done – past six months

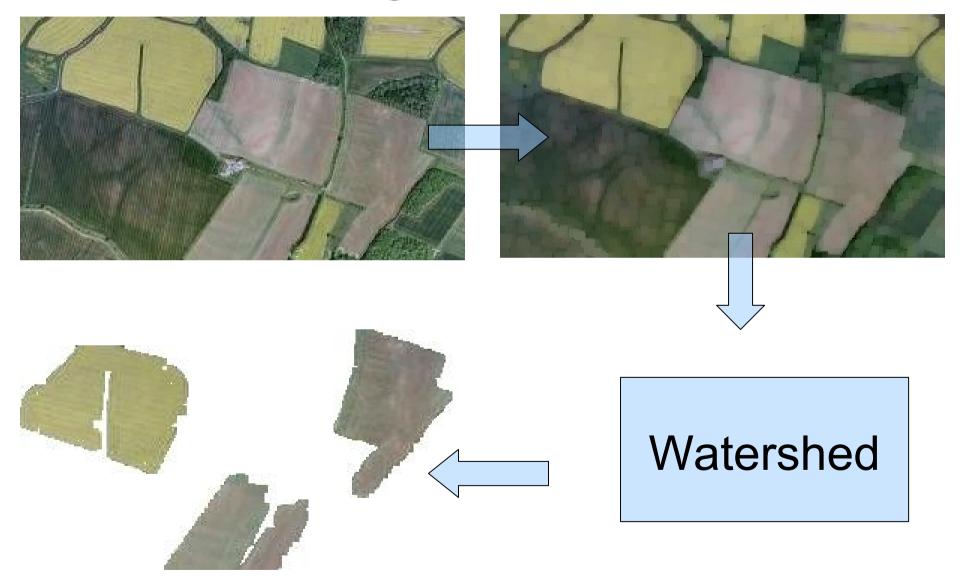
- Image segmentation
 - Edge Detection
 - Morphology
- Simple Image region analysis
 - Perimeter / Area
 - Fractal Dimension
- Applying to new imagery
- Export to GeoTIFF

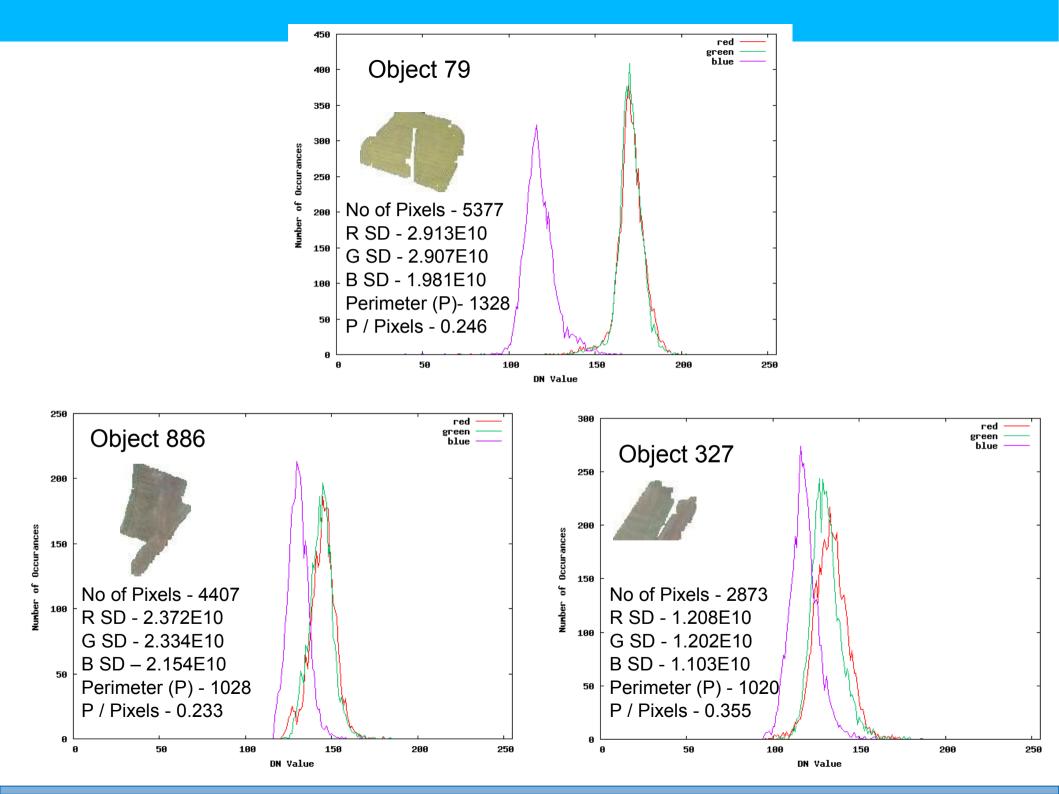
Frame work

- Toolkit to perform tasks
- Written in Java using JAI
- Modular
- Produces Statistics
- Visualise output

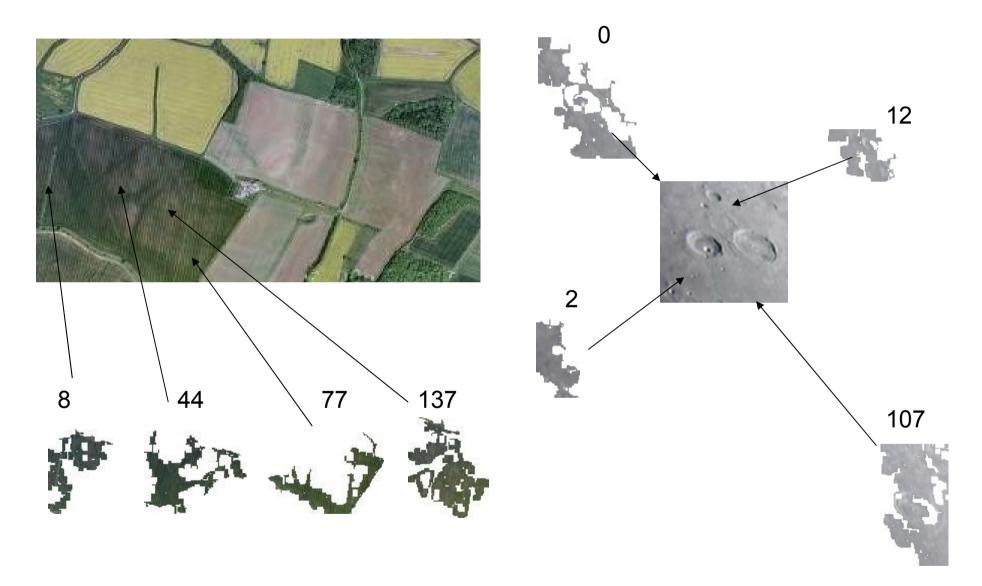


Segmentation





Segmentation Issues



Future work – Next two and a half years

- Image Segmentation
 - Combine segmentation techniques to
- Taxonomy Creation
- Apply to multispectral terrestrial datasets
- Query the taxonomy

Questions?